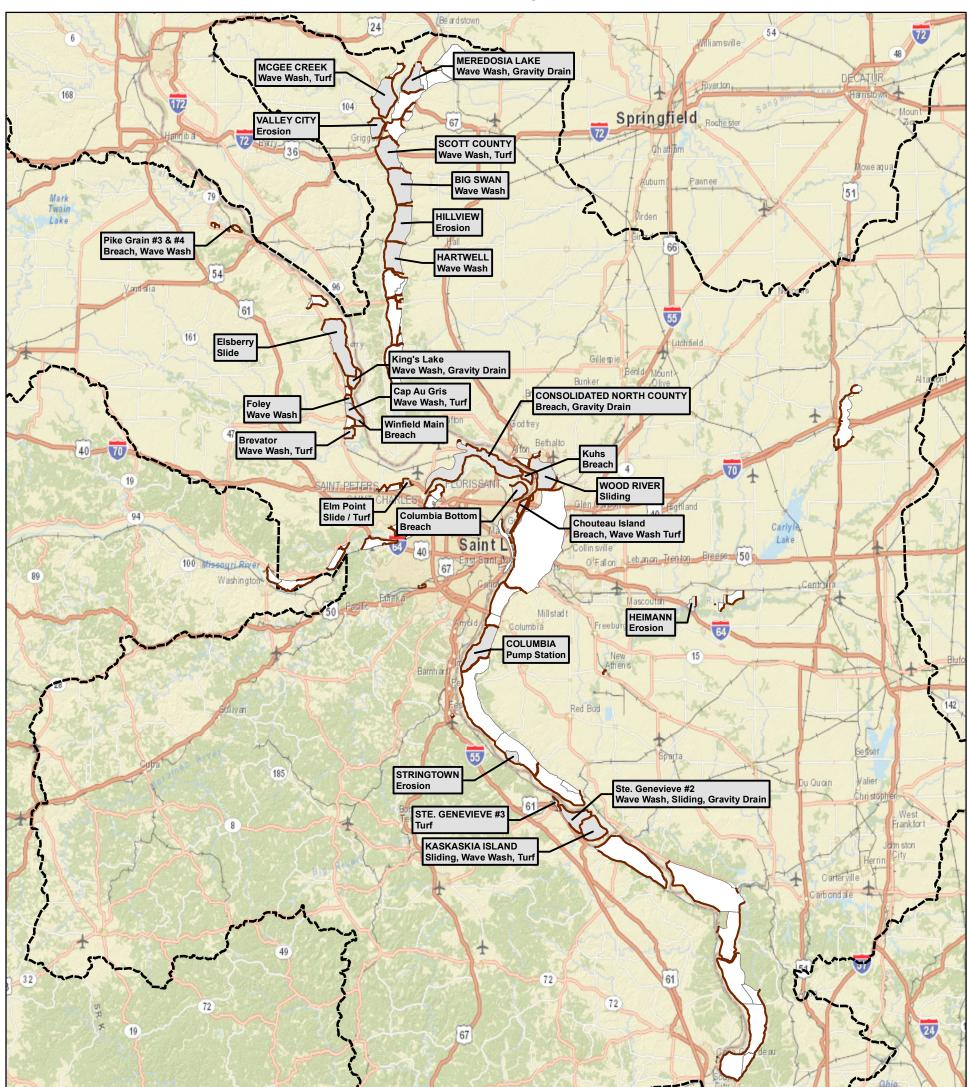
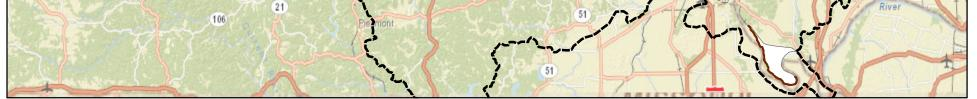


## Summer Flood 2013 MVS PIR Recovery - PL84-99

26 Sept 2013 @ 1200 Hrs





## LOCATION MAP 0 Madison Grand Rapids OWA Des Moines Chicag ILLINOIS INDIANA ld Qindianapo ligfi OSp Gi insas Cincinnat lis buisvilled oFran MISSO KENTUG TENNESSE K ARKANSAS Memphis tle Rock Greet Birmingham oAtl SISSIPI

## Note:

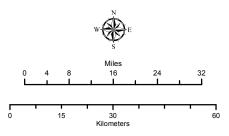
Federally constructed levee names are in caps. Non-federally constructed levees are in lower case.





Assistance Requested

Assistance Not Requested



DISCLAIMER - While the United States Army Corps of Engineers, St. Louis District (hereinafter referred to USACE) has made a reasonable effort to insure the accuracy of the maps and associated data, it should be explicitly noted that USACE makes no warranty, representation or guaranty, either express or implied, as to the content, sequence, accuracy, limeliness or completeness of any of the data provided herein. The USACE, its officers, agents, employees, or servants shall assume no liability of any nature for any errors, omissions, or inaccuracies in the information provided regardless of how caused. The USACE, its officers, agents, employees or servants shall assume no liability for any decisions made or actions taken or not taken by the user of the maps and associated data in reliance upon any information or data furnished here. By using these maps and associated data the user does so entirely at their own risk and explicitly acknowledges that helshe is aware of and agrees to be bound by this disclaimer and agrees not to present any claim or demand of any nature against the USACE, its officers, agents, employees or servants may forum whatsoever for any damages of any nature whatsoever that may result from or may be caused in any way by the use of the maps and associated data.